#### COMPOSITE EXHIBIT "B"



BROWARD COUNTY: Roadway, Drainage, Traffic Misc. Construction

## Dykes Road From NW 12th Street to NW 15th Street BROWARD CO. PAY

WAP

	ITEM #	QUANTITY	UNIT	U.	NIT PRICE	DESCRIPTION		TOTAL
	PNC2119323B 1-01-03	100	DAY	\$		Roadway: Work Zone Sign	\$	40.00
	PNC2119323B 1-01-11	500	DAY	8		Roadway: Charnelizing Device - Types L.H. DI, VP, Drum, or LCD	\$	150.00
	PNC2119323B 1-01-14	10	DAY	8	11.00	Roadway: Arrow Board/Advance Warring Arrow Panel	8	110.00
	PNC2119323B 1-01-22	14	EA	8		Roadway: Inlet Protection System	\$	1,680.00
	PNC2119323B 1-01-40	18,565	SY	8		Roadway: Milling Existing Asphalt Pavement, One Inch Average Depth	8	55,695.00
	PNC2119323B 1-01-43	980	TN	8	135.00	Roadway: Superpave Asphaltic Concrete, Traffic C	\$	132,300.00
	PNC2119323B 1-01-92	2	EA	8	670.00	Roadway: Manhole, Adjust	\$	1,340.00
	PNC2119323B 1-01-93	2	EA	8	400.00	Roadway: Adjust Value Box	\$	800.00
704-3	PNC2119323B 1-03-43	323	EA	8	6.00	Signing and Pavement Markings: Retro-Reflective Pavement Markers	8	1,938.00
	8 7			- 1		Signing and Pavement Markings: Painted Pavement Markings, Standard,	8	
710-11-101	PNC2119323B 1-03-44	1.150	MILE	8	3,500.00	White, Solid, 6 Inch	8	4,025.00
	for any any angles or any	The special section is	19359		and A	Signing and Powement Markings: Painted Powement Markings, Standard,	S.	92,855,65
710-11-123	PNC2119323B 1-03-45	546,000	LF	8	4.00	White, Solid, 12 Inch	8	2,184.00
	Same and a second	T	1,00000		. 8.80%	Signing and Powement Markings: Painted Powement Markings, Standard,	S	2000-00-0
710-11-125	PNC2119323B 1-03-47	50,000	LF	8	6.90	White, Solid, 24 Inch	8	345.00
7	POST CONTRACTOR CONTRACTOR CONTRACTOR	The same of	A11201.010			Signing and Pavement Markings: Painted Pavement Markings, Standard,	S	
710-11-131	PNC2119323B 1-03-48	1,000	MILE	8	4,500.00	White, Skip, 1030 Or 39 Skip, 6 Inch Wide	8	4,500.00
1	8	8	1001000000	100		Signing and Powement Markings: Painted Powement Markings, Standard,	3	
710-11-141	PNC2119323B 1-03-49	0.200	MILE	8	5,000.00	White, 2-4 or 6-10 Dotted, 6 Inch	\$	1,000.00
	8	8		7.		Signing and Powement Markings: Painted Powement Markings, Standard,	3	
710-11-170	PNC2119323B 1-03-51	16,000	EA	8	90.00	White, Arrows	8	1,440.00
	2	2				Signing and Powement Markings: Painted Powement Markings, Standard,	3	
710-11-201	PNC2119323B 1-03-54	1,000	MILE	8	5,000,00	Yellow, Solid, 6 Inch	S	5,000.00
120.00.00				Ť		Signing and Powement Markings: Painted Powement Markings, Standard,	-	
710-11-241	PNC2119323B 1-03-57	0.150	MILE	8	5,000.00	Yellow, 2-4 or 6-10 Dotted, 6 Inch	\$	750.00
				_		Signing and Powement Markings: Painted Powement Markings, Standard,		
710-11-290	PNC2119323B 1-03-58	100,000	SF	8	4.50	Yellow, Island Nose	\$	450.00
				_		Signing and Pavement Markings: Thermophstic Pavement Markings,		
711-11-123	PNC2119323B 1-03-59	546,000	LF	\$	1.60	Standard, White, Solid, 12 Inch	8	873.60
1,00,000	100000000000000000000000000000000000000		200	1		Signing and Pavement Markings: Thermophstic Pavement Markings,	· · · · ·	
711-11-125	PNC2119323B 1-03-61	50,000	LF	8	4.50	Standard, White, Solid, 24 Inch	8	225.00
		1	2007			Signing and Pavement Markings: Thermophstic Pavement Markings,		
711-11-1+1	PNC2119323B 1-03-62	1,000	MILE	8	6,000.00	Standard, White, 2-4 or 6-10 Dotte d, 6 Inch	8	6,000.00
#30-005-00		1				Signing and Pavement Markings: Thermophstic Pavement Markings,		***********
711-11-170	PNC2119323B 1-03-64	16,000	EA	8	110.00	Standard, White, Arrow	8	1,760.00
1000000000	174700-50000 20400355355 - A	10 acres	200500	1	9000000	Signing and Pavement Markings: Thermophstic Pavement Markings,	0.00	***********
711-11-241	PNC2119323B 1-03-67	0.076	MILE	8	6,000.00	Standard, Yellow, 2-4 or 6-10 Dotted, 6 Inch	8	456.00
	91000000000000000000000000000000000000		7000	-		Signing and Powement Markings: Thermophstic Powement Markings,		79,000
711-14-101	PNC2119323B1-03-70	1,000	MILE	\$	6,000.00	Standard, Other Surfaces, White, Solid, 6 Inch	8	6,000.00
744 A- 474	**************************************			+	-	Signing and Pavement Markings; Thermophstic Pavement Markings,	_	
711-14-131	PNC2119323B 1-03-72	1,000	MILE	8	6,000,00	White, Skip, 6 Inch, 10-30 or 3-9 Lane Drop	S	6,000.00
0.00000000		6/2 (5/3d/d)	W. 10	-	Be32000.00	Signing and Pavement Markings; Thermophstic Pavement Markings,	2.5	
711-14-201	PNC2119323B1-03-73	0.780	MILE	8	6,000.00	Standard, Other Surfaces, Yellow, Solid, 6 Inch	s	4,680.00
11-1-101			\$500 mg	1	19/3/19/3		-	-
				1				
3					- 1			
		1		$\top$				
	8			8	- 9		8	
				$\neg$		TOTAL =		239,741.60



#### BROWARD COUNTY: Roadway, Drainage, Traffic Misc. Construction

## NW 97TH AVE Taft Street to NW 24 Street BROWARD CO. PAY

WAP

	ITEM#	QUANTITY	UNIT	U	NIT PRICE	DESCRIPTION	TOTAL
	PNC2119323B1-01-03	100.000	DAY	\$	0.40		\$ 40.00
	PNC2119323B1-01-11	500.000	DAY	\$	0.30	Roadway: Charme lizing Device - Types I, II, DI, VP, Drum, or LCD	\$ 150.00
	PNC2119323B1-01-14	8.000	DAY	8	11.00	Roadway: Arrow Board/Advance Warning Arrow Panel	\$ 88.00
	PNC2119323B1-01-17	44.000	DAY	8		Roadway, Temporary Portable Changeable Message Sign	\$ 836.00
	PNC2119323B1-01-22	12.000	EA	8	120,00	Roadway: Inlet Protection System	\$ 1,440.00
	PNC2119323B1-01-40	19,190.000	SY	\$		Roadway, Milling Existing Asphalt Pavement, One Inch Average Depth	\$ <i>57,57</i> 0.00
	PNC2119323B1-01-43	970.000	TN	8		Roadway: Superpave Asphaltic Concrete, Traffic C	\$ 130,950,00
	PNC2119323B1-01-92	4.000	EA	8		Roadway, Manhole, Adjust	\$ 2,680.00
56000	PNC2119323B1-01-93	3.000	EA	8		Roadway: Adjust Value Box	\$ 1,200,00
102-78	PNC2119323B1-01-15	173.000	EA	\$	5.00	Roadway: Temporary Retroflective Pavement Marker	\$ 865,00
704-3	PNC2119323B1-03-43	243.000	EA	\$	6.00	Signing and Pavement Markings : Retro-Reflective Pavement Markers	\$ 1,458.00
710-11-101	PNC2119323B1-03-44	0.300	MILE	\$	3,500.00	Signing and Pawement Markings: Painted Pawement Markings, Standard, White, Solid, 6 Inch	\$ 1,050.00
710-11-125	PNC2119323B1-03-47	192.000	LF	\$	690	Signing and Pawement Markings: Painted Pawement Markings, Standard, White, Solid, 24 Inch	\$ 1,324.80
	PNC2119323B1-03-48	0.460	MILE	\$	4,500.00	6 "Skip White 10-30	\$ 2,070.00
710-11-141	PNC2119323B1-03-49	0.093	MILE	\$	5,000.00	Signing and Pavement Markings: Painted Pavement Markings, Standard, White, 2-4 or 6-10 Dotted, 6 Inch	\$ 465.00
710-11-170	PNC2119323B1-03-51	8.000	EA	\$	90.00	Signing and Pavement Markings: Painted Pavement Markings, Standard, White, Arrows	\$ 720.00
710-11-201	PNC2119323B1-03-54	0.330	MILE	\$	5,000.00	Signing and Pavement Markings: Painted Pavement Markings, Standard, Yellow, Solid, 6 Inch	\$ 1,650.00
710-11-290	PNC2119323B1-03-58	60.000	SF	\$	4.50	Signing and Pavement Markings: Painted Pavement Markings, Standard, Vellow, Island Nose	\$ 270.00
711-11-125	PNC2119323B1-03-61	192.000	LF	\$	4.50	Signing and Pavement Markings: Thermoplastic Pavement Markings, Standard, White, Solid, 24 Inch	\$ 864.00
711-11-141	PNC2119323B1-03-62	0.460	MILE	8	6,000.00	Signing and Pavement Markings: Thermoplastic Pavement Markings, Standard, White, 2-4 or 6-10 Dotted, 6 Inch	\$ 2,760.00
711-11-170	PNC2119323B1-03-64	8.000	EA	8	110.00	Signing and Pavement Markings: Thermoplastic Pavement Markings, Standard, White, Arrow	\$ 880.00
711-14-101	PNC2119323B1-03-70	0.300	MILE	\$	6,000.00	Signing and Pavement Markings: Thermoplastic Pavement Markings, Standard, Other Surfaces, White, Solid, 6 Inch	\$ 1,800.00
711-14-201	PNC2119323B1-03-73	0.330	MILE	\$	6,000.00	Signing and Pavement Markings: Thermoplastic Pavement Markings, Standard, Other Sunfaces, Vellow, Solid, 6 Inch	\$ 1,980.00
				F			
		2				TOTAL =	213,110.80



#### BROWARD COUNTY: Roadway, Drainage, Traffic Misc. Construction

#### Westview Neighborhood

WAP

	BROWARD CO. PAY	OTTALEMENTS	UNIT		NIT PRICE	D. D. C. D. D. C.		TOTAL
	(i) (i) (ii) (ii) (ii) (ii) (ii) (ii) (	QUANTITY		3-07		DESCRIPTION		1777700000
	PNC 2119323B1-01-03	120,000	DAY	\$	0.40	Roadsvay: Work Zone Sign Roadsvay: Channelizing Device - Types I, II, DI, VP, Drum, or	\$	48.00
	PNC 2119323B1-01-11	2,000,000	DAY	\$	0.30		\$	600.00
	PNC 2119323B1-01-14	20,000	DAY	8	11.00	Roadway: Arrow Board/Advance Warning Arrow Panel	\$	220.00
	PNC 2119323B1-01-17	52,000	DAY	8	19.00	Roadway, Temporary Portable Changeable Message Sign	8	.988.00
	PNC 2119323B1-01-22	20,000	EA	\$	120.00	Roadway: Inlet Protection System	\$	2,400.00
	PNC 2119323B1-01-40	73,258,000	SY	8	3.00	Roadway: Milling Existing Asphalt Pavement, One Inch Average Depth	s	219,774,00
	PNC 2119323B1-01-43	3,720,000	TN	8	135.00	Roadway: Superpave Asphaltic Concrete, Traffic C	\$	502,200.00
	PNC 2119323B1-01-92	56,000	EA	8	670.00	Roadway: Manhole, Adjust	\$	37,520.00
	PNC 2119323B1-01-93	46,000	EA	8	400.00		\$	18,400.00
102-78	PNC 2119323B1-01-15	509,000	EA	8	5.00	Roadway, Temporary Retroflective Pavement Marker	8	2,545,00
706-3	PNC 2119323B1-03-43	165,000	EA	8	6.00	Signing and Pavement Markings: Retro-Reflective Pavement Markers	\$	990.00
710-11-101	PNC 2119323B1-03-44	0.330	MILE	8	3,500.00	Signing and Pavement Markings: Painted Pavement Markings, Standard, White, Solid, 6 Inch	\$	1,155.00
710-11-123	PNC 2119323B1-03-45	126,000	LF	\$	4.00	Signing and Powement Markings; Painted Powement Markings, Standard, White, Solid, 12 Inch Signing and Fowement markings; Fartied Fowement Markings,	\$	504.00
	PNC 2119323B1-03-46	150,000	LF	8	6.00	Standard, White, Solid, 18 Inch	\$	% 900 £0
710-11-125	PNC 2119323B1-03-47	912,000	LF	8	6.90	Signing and Pavement Markings: Painted Pavement Markings, Standard, White, Solid, 24 Inch	\$	6,292.80
710-11-141	PNC 2119323B1-03-49	0.164	MILE	8	5,000.00	Signing and Pavement Markings: Painted Pavement Markings, Standard, White, 2-4 or 6-10 Dotted, 6 Inch	8	820.00
710-11-170	PNC 2119323B1-03-51	13,000	EA	\$	90.00	Signing and Powement Markings: Painted Powement Markings, Standard, White, Arrows	\$	1,170.00
710-11-201	PNC 2119323B1-03-54	1930	MILE	\$	5,000.00	Signing and Pavement Markings: Painted Pavement Markings, Standard, Vellow, Solid, 6 Inch	\$	9,650.00
711-11-123	PNC 2119323B1-03-59	126,000	LF	\$	1.60	Signing and Pavement Markings: Thermoplastic Pavement Markings, Standard, White, Solid, 12 Inch	\$	201.60
	PNC 2119323B1-03-60	150,000	LF	8	2.50	Signing and Pavement Markings: Thermoplastic Pavement Markings, Standard, White, Solid, 18 Inch	8	375.00
711-11-125	PNC2119323B1-03-61	912,000	LF	8	4.50	Signing and Pawement Markings: Thermoplastic Pawement Markings, Standard, White, Solid, 24 Inch	\$	4,104.00
711-11-141	PNC 2119323B1-03-62	0.164	MILE	\$	6,000.00	Signing and Powement Markings: Thermoplastic Powement Markings, Standard, White, 2-4 or 6-10 Dotted, 6 Inch	\$	984.00
711-11-170	PNC 2119323B1-03-64	13,000	EA	8	110.00	Signing and Powement Markings: Thermoplastic Powement Markings, Standard, White, Arrow	\$	1,430.00
711-16-101	PNC 2119323B1-03-70	0.110	MILE	\$	6,000.00	Signing and Pavement Markings: Thermoplastic Pavement Markings, Standard, Other Surfaces, White, Solid, 6 Inch	\$	660.00
711-16-201	PNC 2119323B1-03-73	1930	MILE	8	6,000.00	Signing and Pavement Markings: Thermoplastic Pavement. Markings, Standard, Other Surfaces, Yellow, Solid, 6 Inch	\$	11,580.00
	3					TOTAL=		825,511.4



WAP

#### BRUWARD COUNTY: Roadway, Dramage, Traffic Misc. Construction

#### h Place from NW 107 Avenue to East of NW 104 Avenue NW 17 Pace ,NW 104 Ave, NW 104 Terrace and NW 105 Ave

BROWARD CO PAY

	BROWARD CO. PAY	OUANTITY	UNIT	UIN	TT PRICE	DESCRIPTION		TOTAL
	PNC2119323B 1-01-03	100.000	DAY	18		Roadway: Work Zone Sign	\$	40.00
	PNC2119323B 1-01-11	400.000	DAY	\$	030	Roadway: Channelizing Device - Types I, II, DI, VP, Drum, or LCD	8	120.00
	PNC2119323B 1-01-14	8,000	DAY	\$		Roadway: Arrow Board/Advance Warning Arrow Panel	\$	88.00
	PNC2119323B 1-01-17	32,000	DAY	\$	19.00	Roadway: Temporary Portable Changeable Message Sign	\$	608.00
	PNC2119323B 1-01-22	10,000	EA	\$	120.00	Roadway: Inlet Protection System	\$	1,200.00
	PNC2119323B 1-01-40	10,345,000	SY	\$	3.00	Roadway: Milling Existing Asphalt Pavement, One Inch Average Depth	8	31,035,00
	PNC2119323B 1-01-43	530,000	TN	\$	135.00	Roadway: Superpave Asphaltic Concrete, Traffic C	\$	71,550,00
	PNC2119323B 1-01-92	10,000	EA	8	670,00	Roadway: Manhole, Adjust	\$	6,700.00
	PNC2119323B 1-01-93	3,000	EA	\$	400.00	Roadway: Adjust Valve Box	\$	1,200.00
102-78	PNC2119323B 1-01-15	54,000	EA	\$	5.00	Roadway: Temporary Retroflective Pavement Marker	\$	270.00
706-3	PNC2119323B 1-03-43	58,000	EA	8	6.00	Signing and Pavement Markings: Retro-Reflective Pavement Markers	8	348.00
710-11-125	PNC2119323B 1-03-51	1,000	EA	8	90.00	Signing and Pavement Markings: Painted Pavement Markings Arrow	\$	90.00
	PNC2119323B 1-03-47	151.000	LF	8	690	Signing and Pawement Markings: Painted Pawement Markings, Standard, White, Solid, 24 Inch	8	1,041.90
710-11-201	PNC2119323B1-03-54	0.230	MILE	8	00.000,2	Signing and Pavement Markings: Painted Pavement Markings, Standard, Yellow, Solid, 6 Inch	8	1,150,00
710-11-241	PNC2119323B 1-03-57	0.050	MILE	8	5,000.00	Signing and Pavement Markings: Painted Pavement Markings, Standard, Vellow, 2-4 or 6-10 Dotted, 6 Inch	8	250,00
711-11-125	PNC2119323B 1-03-61	151.000	LF	8	4.50	Signing and Pawement Markings: Thermophstir Pawement Markings, Standard, White, Solid, 24 Inch	8	679.50
711-11-241	PNC2119323B1-03-67	0.050	MILE	\$	00.000,6	Signing and Pavement Markings: Thermophstir Pavement Markings, Standard, Vellow, 2-4 or 6-10 Dotted, 6 Inch	\$	300,00
711-16-201	PNC2119323B1-03-69	1,000	EA	\$	135.00	Signing and Pavement Markings: Thermophstic Pavement.  Marking Arrows	\$	135,00
	PNC2119323B 1-03-73	0 230	Mile	\$	00.000,6	Signing and Pavement Markings: Thermophstic Pavement Marking Solid 6" Yellow	\$	1,380.00
	81			1		TOTAL =		118,185.40

Date Printed: 6/4/2020 MW 17 Place 18th place (2) Abx

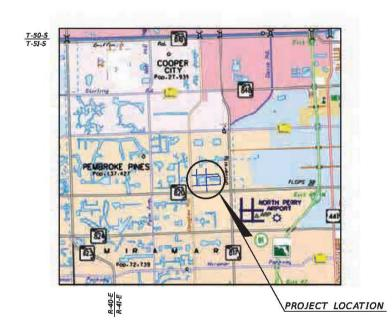
#### CONTRACT PLANS

## RESURFACING AND STRIPING PLANS WESTVIEW NEIGHBORHOOD

INDEX OF CONTRACT PLANS

SHEET NO. SHEET DESCRIPTION

5-1 KEY SHEET 5-2 PLAN LAYOUT 5-3 TO S-29 PLAN SHEETS 5-30 DETAILS






MAYOR VICE MAYOR COMMISSIONER COMMISSIONER

CITY MANAGER CITY ATTORNEY FRANK C. ORTIS IRIS A. SIPLE JAY. D. SCHWARTZ LARISSA CHANZES

CHARLES F. DODGE SAM GOREN

Always call 611 two full business days before you dig

Sunshine 811.com



SHEET NO.

CITY OF PEMBROKE PINES PROJECT MANAGER: Karl M. Kennedy, PE, CFM

#### WESTVIEW NEIGHBORHOOD



SHEET NO.

5-2

**LEGEND** 

RESURFACING

#### WESTVIEW NEIGHBORHOOD





NO. 5-3

#### RESURFACING

**LEGEND** 

#### WESTVIEW NEIGHBORHOOD





LEGEND

RESURFACING

#### WESTVIEW NEIGHBORHOOD





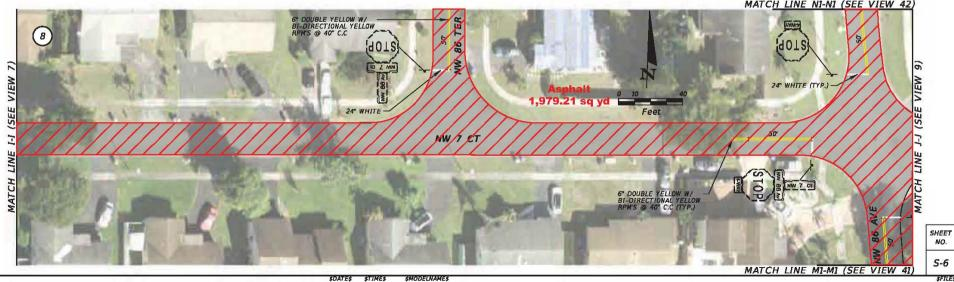
**LEGEND** 

RESURFACING

## CITY OF PEMBROKE PINES

#### WESTVIEW NEIGHBORHOOD



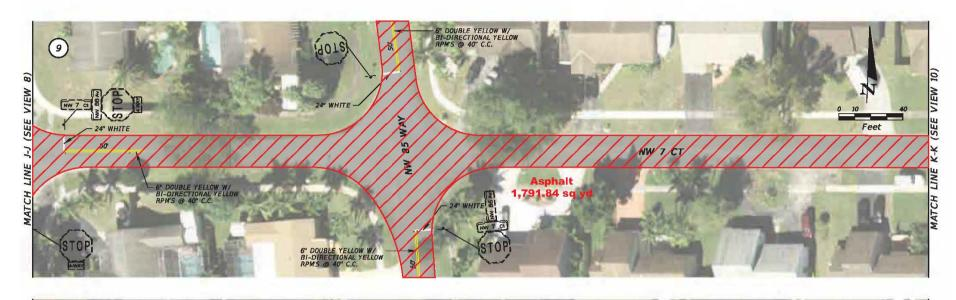


NO. 5-6

**LEGEND** 

RESURFACING

#### WESTVIEW NEIGHBORHOOD





#### WESTVIEW NEIGHBORHOOD





SHEET NO.

\$DATE\$ \$TIME\$ \$MODELNAME\$

**LEGEND** 

RESURFACING

\$FILE



#### WESTVIEW NEIGHBORHOOD





5-9

DESUBEACING

**LEGEND** 

RESURFACING

#### WESTVIEW NEIGHBORHOOD





\$MODELNAME\$

SHEET NO.

\$DATE\$

FILES

#### WESTVIEW NEIGHBORHOOD





SHEET NO. S-11

ierş \$date\$ \$time\$ \$modelname\$

**LEGEND** 

RESURFACING

\$FILE

**LEGEND** 

RESURFACING

#### WESTVIEW NEIGHBORHOOD





## WESTVIEW NEIGHBORHOOD





SHEET NO.

S-13

ATE\$ \$TIME\$ \$MODELNAME\$

**LEGEND** 

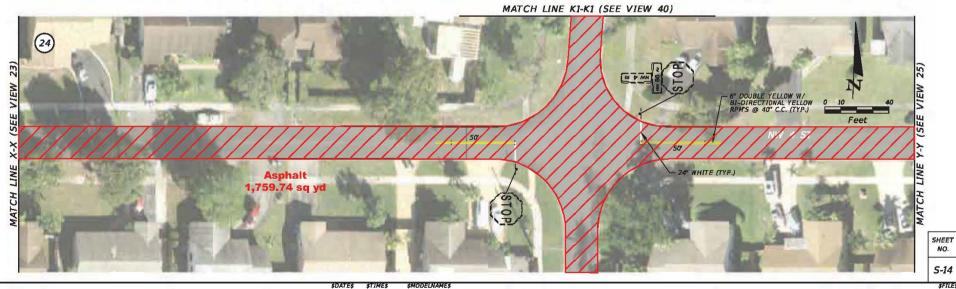
RESURFACING

RESURFACING

**LEGEND** 

#### WESTVIEW NEIGHBORHOOD

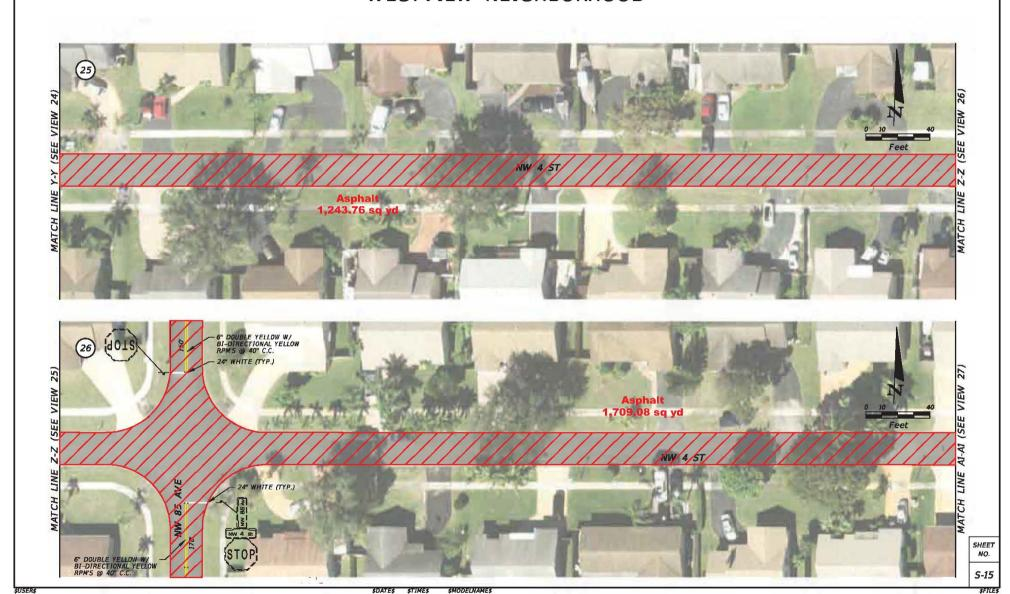




**LEGEND** 

RESURFACING

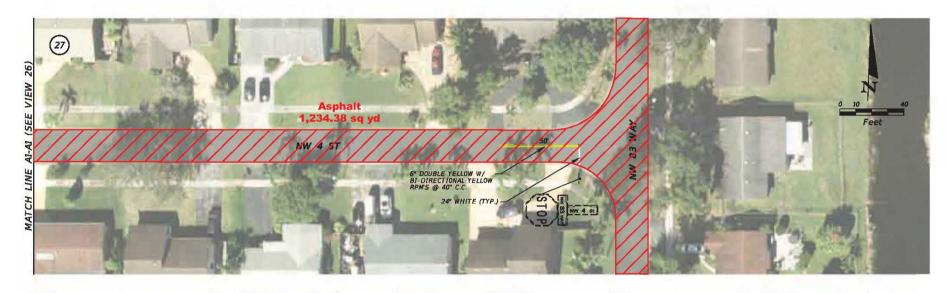
#### WESTVIEW NEIGHBORHOOD

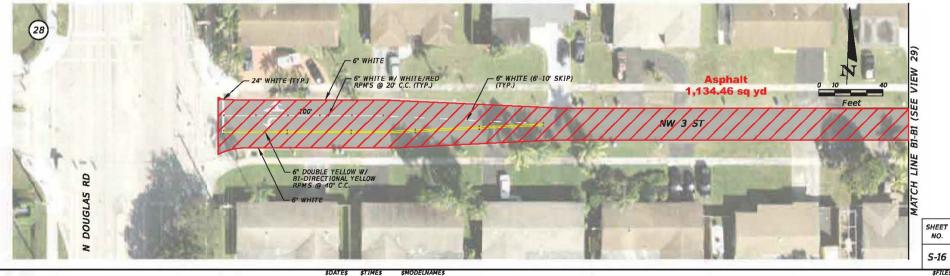


## WESTVIEW NEIGHBORHOOD

**LEGEND** 

RESURFACING

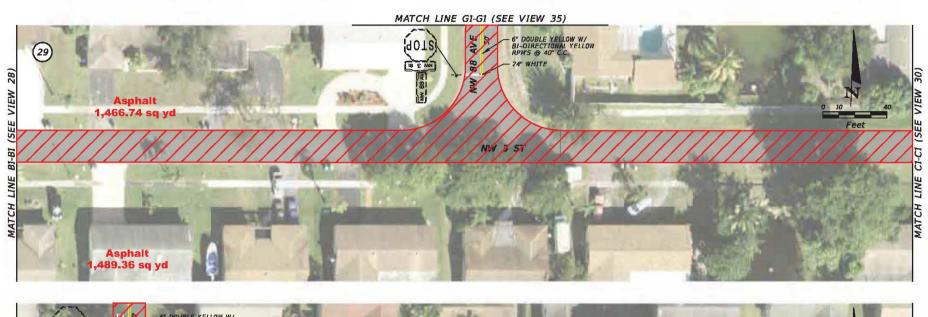




**LEGEND** 

RESURFACING

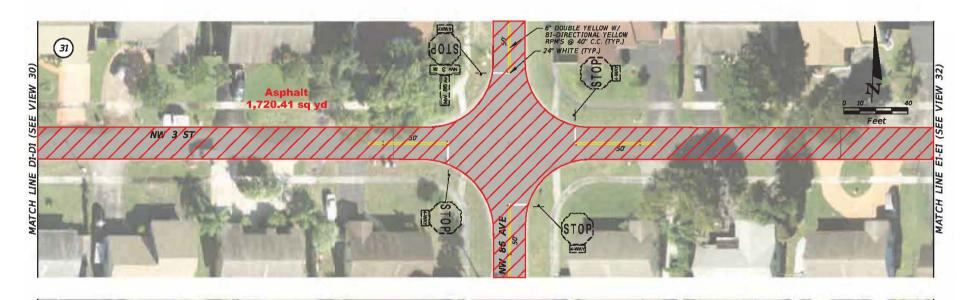
#### WESTVIEW NEIGHBORHOOD





SHEET NO. S-17

#### WESTVIEW NEIGHBORHOOD





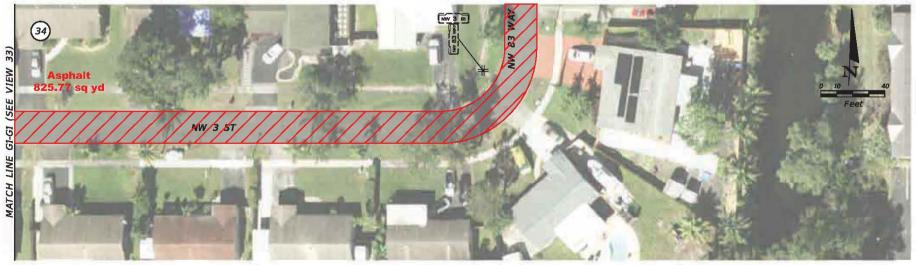
SHEET NO. S-18

**LEGEND** 

RESURFACING

#### WESTVIEW NEIGHBORHOOD





SHEET NO.

S-19

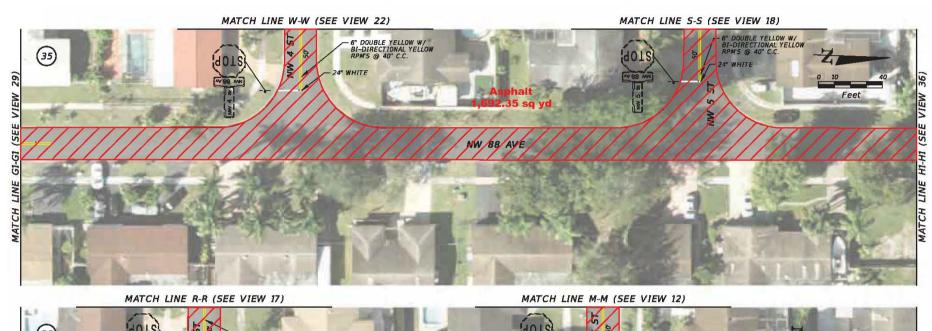
**LEGEND** 

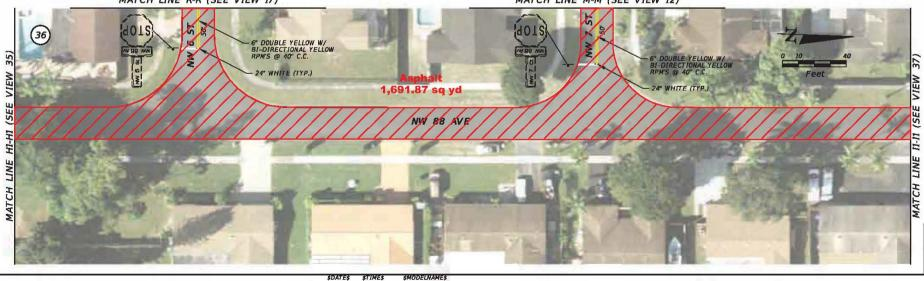
RESURFACING

#### WESTVIEW NEIGHBORHOOD

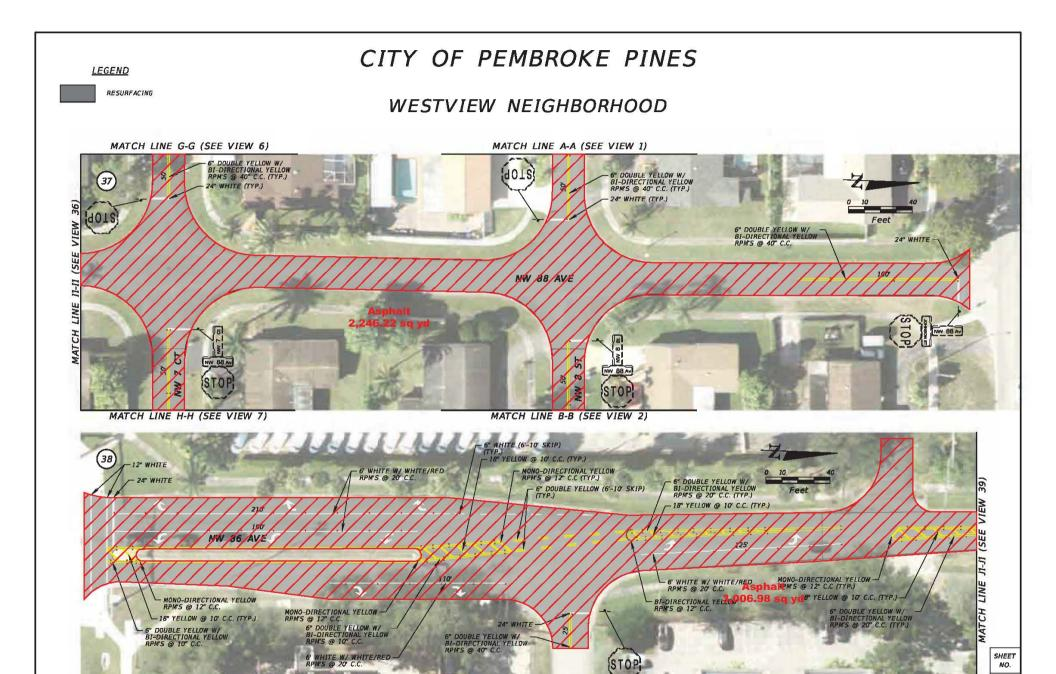
**LEGEND** 

RESURFACING





SHEET NO.



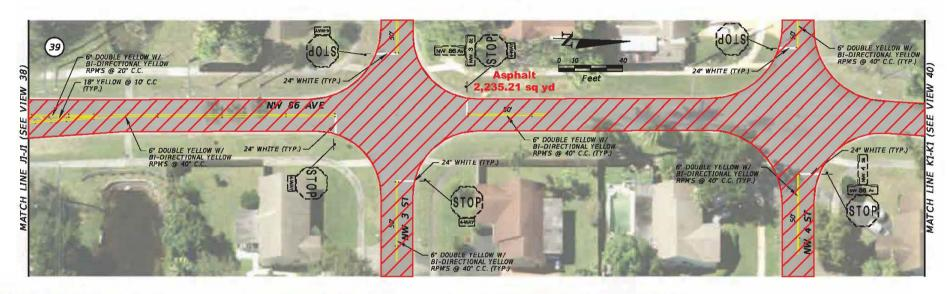
\$DATE\$ \$TIME\$ \$MODELNAME\$

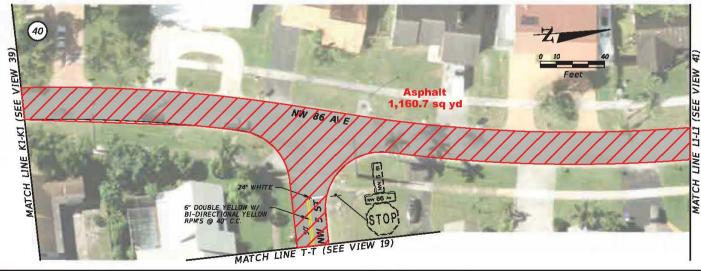
5-21

#### RESURFACING

**LEGEND** 

#### WESTVIEW NEIGHBORHOOD





SHEET NO.

5-22

ER\$ \$DATE\$ \$TIME\$ \$MODELNAME\$

#### WESTVIEW NEIGHBORHOOD





SHEET NO.

*S-23* 

\$DATE\$ \$TIMES \$MODELNAME\$

**LEGEND** 

RESURFACING

\$FILE

## LEGEND RESURFACING

#### WESTVIEW NEIGHBORHOOD





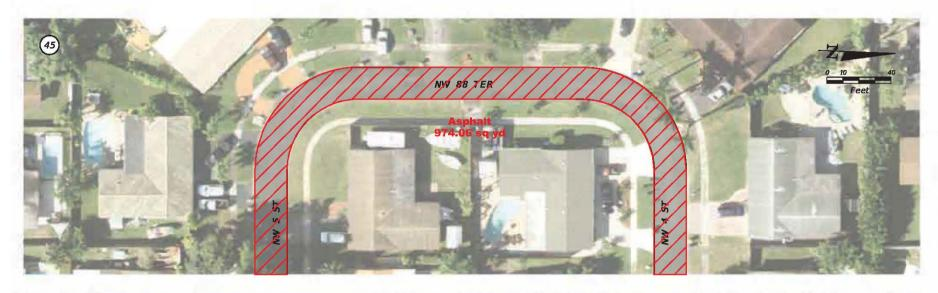
SHEET NO.

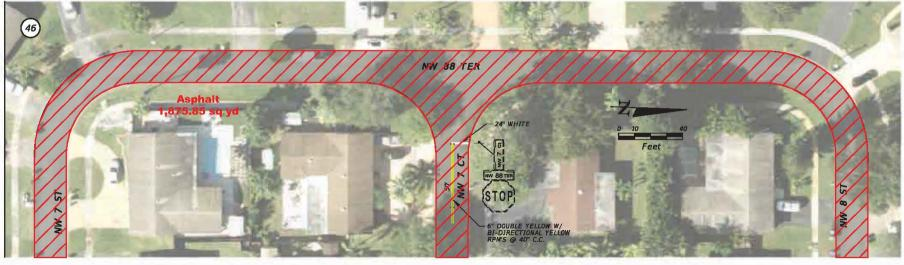
5-24

**LEGEND** 

RESURFACING

#### WESTVIEW NEIGHBORHOOD

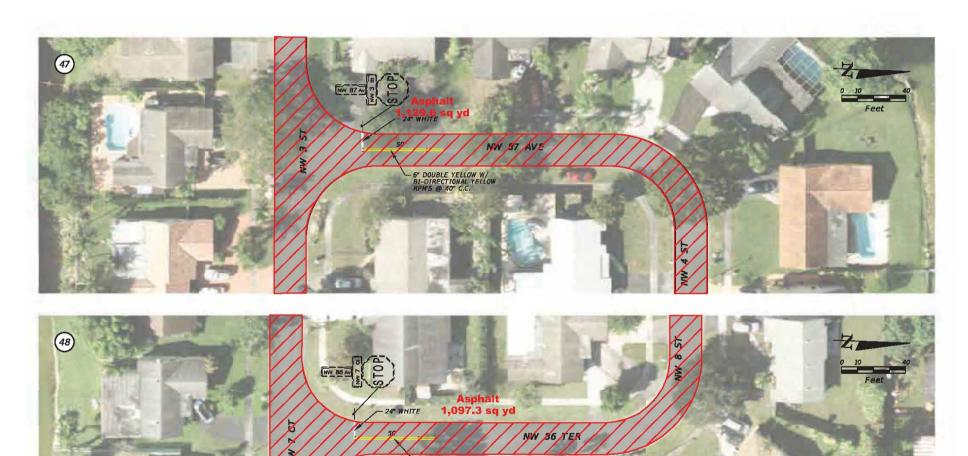




SHEET NO.

S-25 \$MODELNAME\$

## WESTVIEW NEIGHBORHOOD



6" DOUBLE YELLOW W/ BI-DIRECTIONAL YELLOW RPM'S @ 40" C.C.

> SHEET NO.

S-26

\$DATE\$ \$TIME\$ \$MODELNAME\$

**LEGEND** 

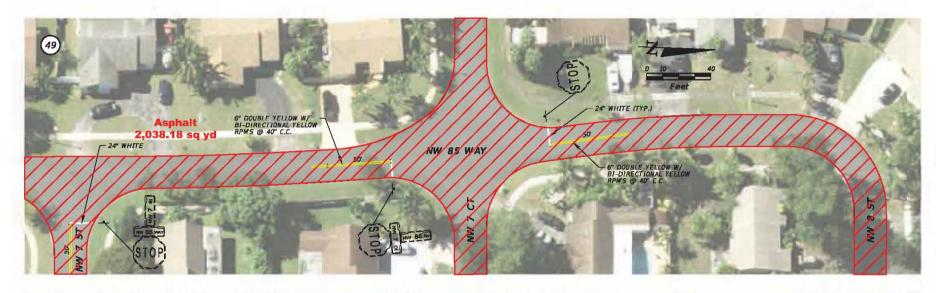
RESURFACING

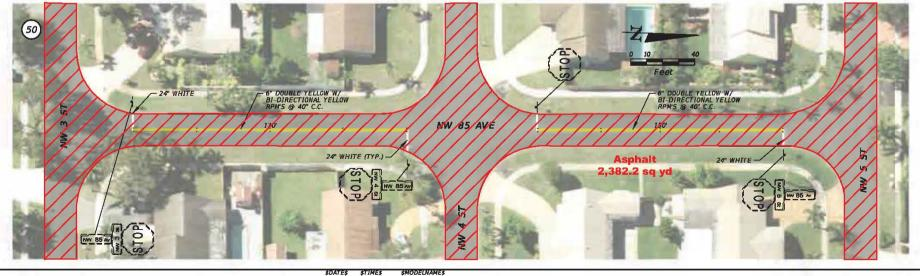
\$FILE

## WESTVIEW NEIGHBORHOOD

**LEGEND** 

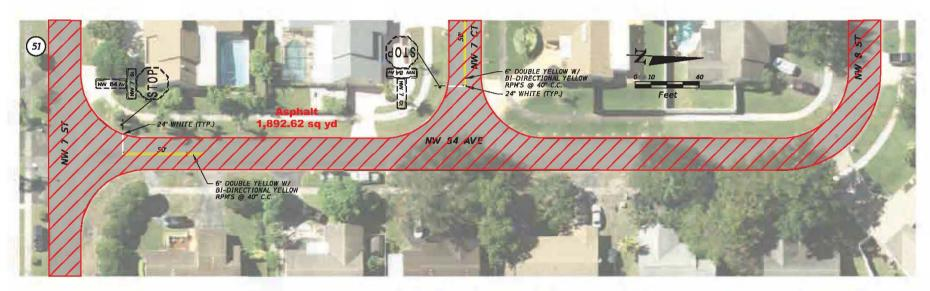
RESURFACING

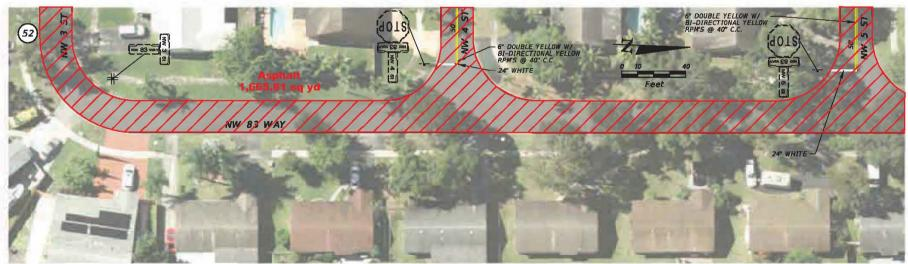




SHEET NO.

#### WESTVIEW NEIGHBORHOOD





SHEET NO.

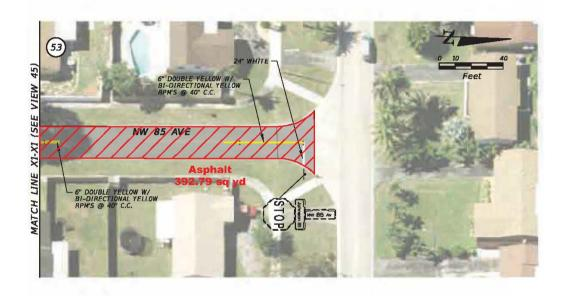
S-28

**LEGEND** 

RESURFACING



#### WESTVIEW NEIGHBORHOOD



SHEET NO.

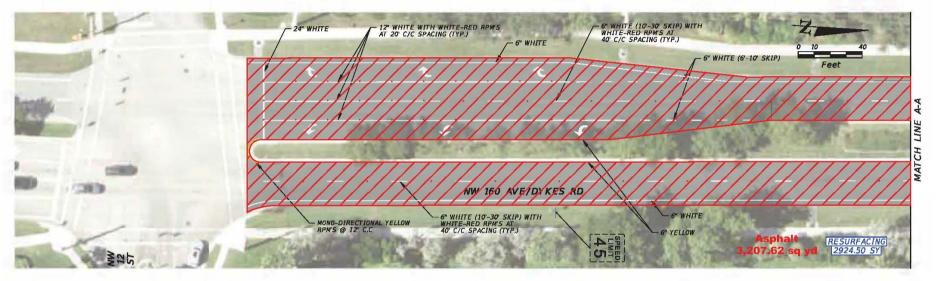
S-29

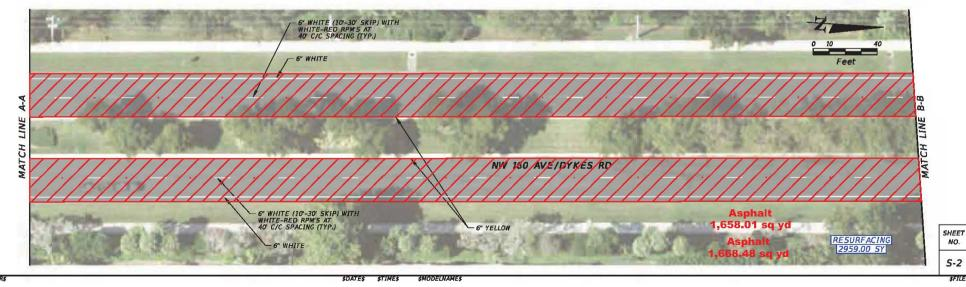
<u>LEGEND</u>

RESURFACING

# CITY OF PEMBROKE PINES DYKES RD FROM NW 12th STREET TO NW 15th STREET (WEST)



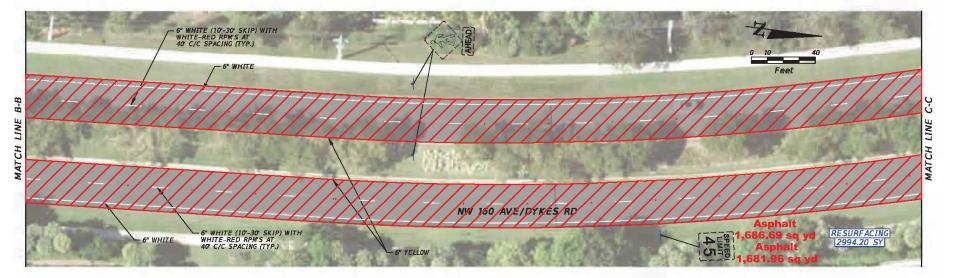


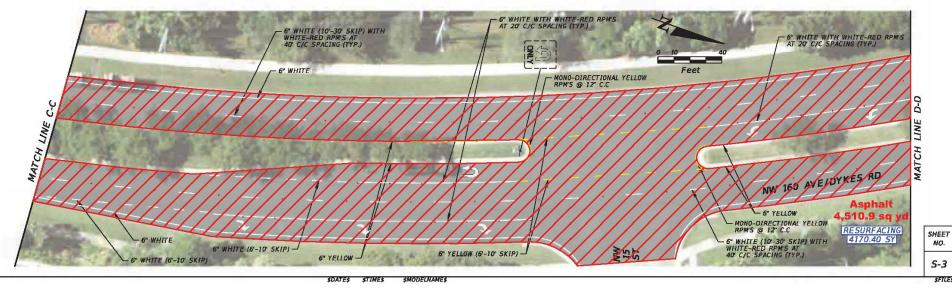


LEGEND RESURFACING

# CITY OF PEMBROKE PINES DYKES RD FROM NW 12th STREET TO NW 15th STREET (WEST)



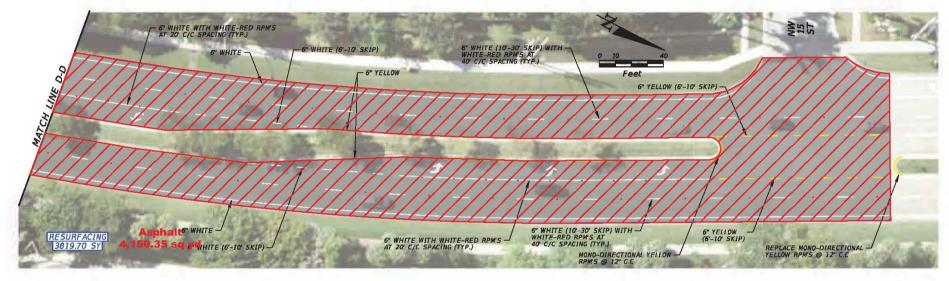




LEGEND RESURFACING

# CITY OF PEMBROKE PINES DYKES RD FROM NW 12th STREET TO NW 15th STREET (WEST)





SHEET NO.

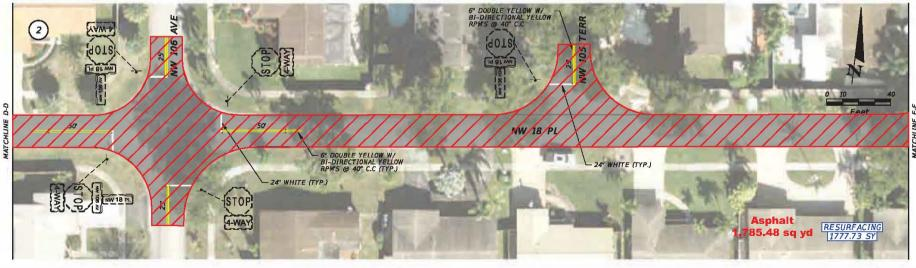
5-4

### CITY OF PEMBROKE PINES









SHEET NO.

\$USER\$


SDATES STIMES SMODELNAMES

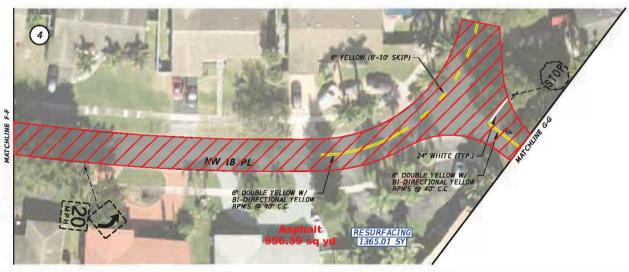
\$FILE

### CITY OF PEMBROKE PINES

### NW 18TH PLACE FROM NW 107TH AVENUE TO EAST OF NW 104TH AVENUE









SHEET NO.

5-4


\$DATE\$ \$TIME\$ \$MODELNAME\$

\$FILE

### CITY OF PEMBROKE PINES

### NW 18TH PLACE FROM NW 107TH AVENUE TO EAST OF NW 104TH AVENUE



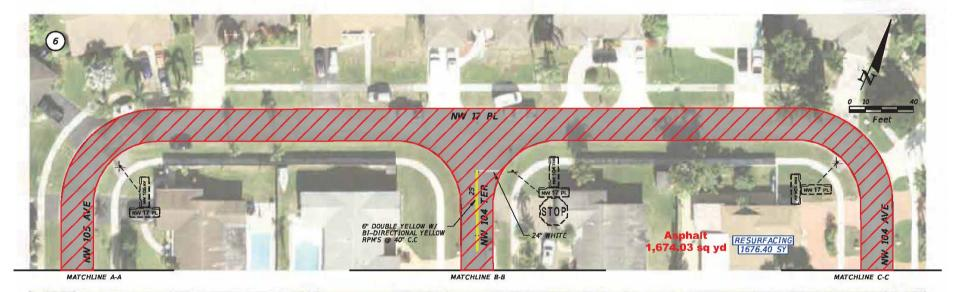


SHEET NO.

### CITY OF PEMBROKE PINES



### NW 17TH PLACE AND NW 104TH AVENUE





SHEET NO.

5-6

<u>LEGEND</u>

RESURFACING

### CITY OF PEMBROKE PINES



### NW 104TH TERRACE AND NW 105TH AVENUE




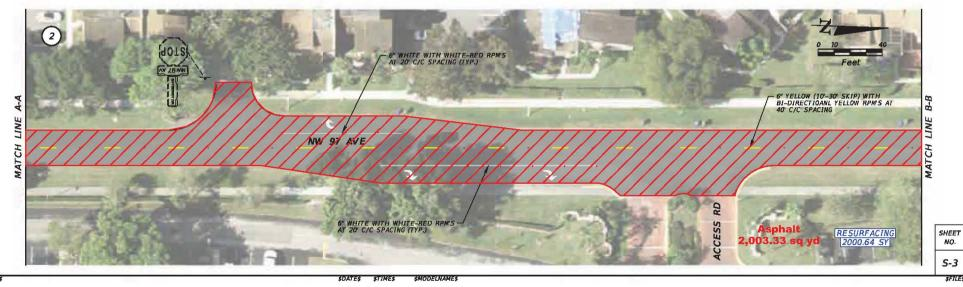


SHEET NO.

# CITY OF PEMBROKE PINES NW 97TH AVENUE FROM TAFT STREET TO NW 24TH STREET







## CITY OF PEMBROKE PINES NW 97TH AVENUE FROM TAFT STREET TO NW 24TH STREET







SDATES STIMES SMODELNAMES

5-4

## CITY OF PEMBROKE PINES NW 97TH AVENUE FROM TAFT STREET

TO NW 24TH STREET

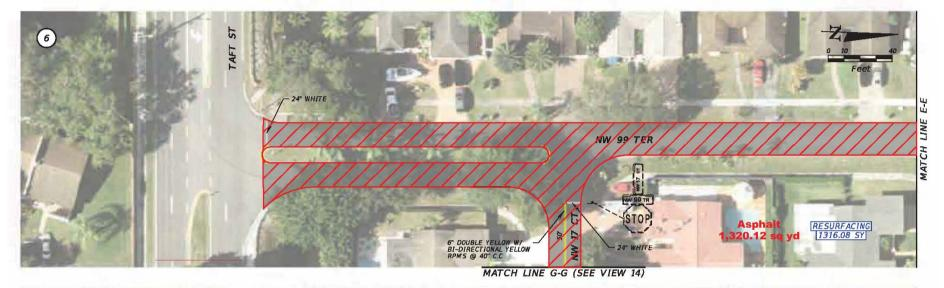




SHEET NO.

# CITY OF PEMBROKE PINES NW 99TH TERRACE FROM TAFT STREET TO NW 21 STREET








<u>LEGEND</u>

RESURFACING

# CITY OF PEMBROKE PINES NW 99TH TERRACE FROM TAFT STREET TO NW 21 STREET

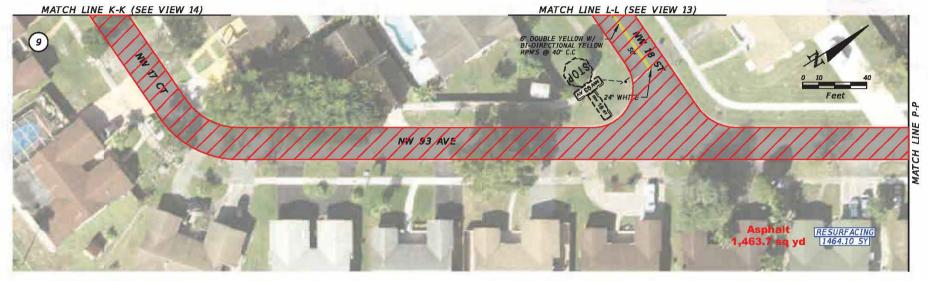




SHEET NO.

# CITY OF PEMBROKE PINES NW 93RD AVENUE FROM NW 17TH COURT TO NW 20 STREET








SHEET NO.

### CITY OF PEMBROKE PINES

### NW 19TH STREET AND NW 20TH STREET







### **LEGEND**

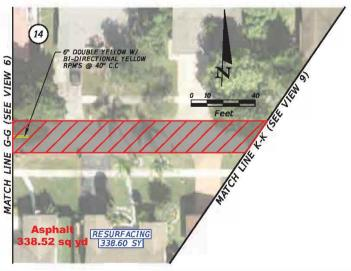
### RESURFACING

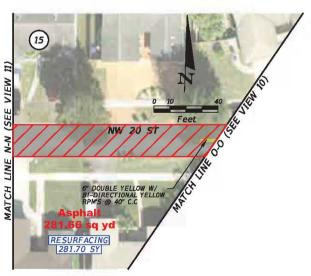
### CITY OF PEMBROKE PINES



### NW 20TH STREET, NW 18TH STREET AND NW 17TH COURT







SHEET NO.

ATE\$ \$TIME\$ \$MODELNAME\$

